THE UNNAMED HURRICANE



- 0. THE UNNAMED HURRICANE Story Preface
- 1. THE ANDREA GAIL
- 2. LONG-LINING for SWORDFISH
- 3. PREDICTING BAD WEATHER
- 4. PREDICTING DANGEROUS STORMS
- 5. THE PERFECT STORM DEVELOPS
- 6. DEATH ON THE HIGH SEAS
- 7. ANOTHER MAELSTROM
- 8. RESCUE EFFORTS AT SEA

9. THE UNNAMED HURRICANE

10. NEIGHBORS IN DEATH



Graphic of GOES 8 Satellite, online courtesy NOAA.

By <u>early morning</u> on November 1, the weakening system had once again become a tropical storm. Within <u>ten</u> <u>hours</u>, it developed into a hurricane in the same <u>general location</u> where the Halloween Storm had formed just days before.

The Goes 7 Satellite recorded the hurricane at <u>peak</u> intensity on November 1, 1991 at 1801 UTC. By the next day, before the hurricane could make <u>landfall at Nova Scotia</u>, it had once again weakened and became a tropical storm.

Officials at the National Weather Service never gave the hurricane a name. They thought it would be too confusing since the Perfect Storm (also known as the Halloween Storm) had occurred just days before. As a result, the hurricane is simply known as the "Unnamed Hurricane of 1991."

Where was the rest of the swordfish fleet during one of the worst New England storms of the century? Some of the boats were north. Linda Greenlaw was east of the worst of it, at 45N, 45W. (Follow this link to see her exact location compared to the storm - which is Track #8.) "We were lucky," she says.

Not so lucky was another ship, at another time, only 300 miles away from the place where *Andrea Gail* met her end. The other ship? The *Titanic*.


See Alignments to State and Common Core standards for this story online at:

http://www.awesomestories.com/asset/AcademicAlignment/THE-UNNAMED-HURRICANE-Perfect-Storm-The

See Learning Tasks for this story online at:

http://www.awesomestories.com/asset/AcademicActivities/THE-UNNAMED-HURRICANE-Perfect-Storm-The

Media Stream



November 1 Weather Outlook - Satellite Photo Image online, courtesy NOAA.

ים או

View this asset at:

http://www.awesomestories.com/asset/view/November-1-Weather-Outlook-Satellite-Photo




<u>Unnamed Hurricane - Satellite Photo</u>

Image online, courtesy NOAA.

PD

View this asset at:

http://www.awesomestories.com/asset/view/Unnamed-Hurricane-Satellite-Photo




Hurricane Location - Satellite Photo

Image online, courtesy NOAA.

PD

View this asset at:

http://www.awesomestories.com/asset/view/Hurricane-Location-Satellite-Photo




Hurricane at Peak Intensity - Satellite Photo

Image online, courtesy NOAA.

PD

View this asset at:

http://www.awesomestories.com/asset/view/Hurricane-at-Peak-Intensity-Satellite-Photo



Landfall at Nova Scotia - Satellite Photo

Image online, courtesy NOAA.

View this asset at:

http://www.awesomestories.com/asset/view/Landfall-at-Nova-Scotia-Satellite-Photo



North Atlantic Hurricane Tracking Chart

Image online, courtesy NOAA.

PD

View this asset at:

 $\underline{\text{http://www.awesomestories.com/asset/view/North-Atlantic-Hurricane-Tracking-Chart}}$